

India Meteorological Department (Ministry of Earth Sciences)

NATIONAL BULLETIN NO. 17 (BOB/07/2024)

TIME OF ISSUE: 1630 HOURS IST

DATED: 28.11.2024

FROM: INDIA METEOROLOGICAL DEPARTMENT (FAX NO. 24643965/24699216/24623220)

TO: CONTROL ROOM, NDM, MINISTRY OF HOME AFFAIRS (FAX.NO. 23093750) CONTROL ROOM NDMA (FAX.NO. 26701729) CABINET SECRETARIAT (FAX.NO.23012284, 23018638) PS TO HON'BLE MINISTER FOR S & T AND EARTH SCIENCES (FAX NO.23316745) SECRETARY, MOES (FAX NO. 24629777) H.Q. (INTEGRATED DEFENCE STAFF AND CDS) (FAX NO. 23005137/23005147) **DIRECTOR GENERAL, DOORDARSHAN (23385843)** DIRECTOR GENERAL, AIR (23421105, 23421219) PIB MOES (FAX NO. 23389042) UNI (FAX NO. 23355841) D.G. NATIONAL DISASTER RESPONSE FORCE (NDRF) (FAX NO. 26105912, 2436 3260) DIRECTOR, PUNCTUALITY, INDIAN RAILWAYS (FAX NO. 23388503) CHIEF SECRETARY, ANDAMAN & NICOBAR ISLANDS (FAX NO. 03192-232656) CHIEF SECRETARY, TAMIL NADU (FAX NO. 044-25672304) CHIEF SECRETARY, ANDHRA PRADESH (FAX NO. 0863-2441029) CHIEF SECRETARY, PUDUCHERRY (FAX NO. 0413-2334145) CHIEF SECRETARY, ODISHA (FAX NO. 0674-2536660)

Sub: Deep depression over Southwest Bay of Bengal

The Deep Depression over Southwest Bay of Bengal moved slowly northnortheastwards with a speed of 3 Kmph during past 6 hours and lay centred at 1130 hours IST of today, the 28th November 2024 over the same region near latitude 9.2°N and longitude 82.3°E, about 130 km east-northeast of Trincomalee, 320 km eastsoutheast of Nagappattinam, 410 km southeast of Puducherry and 480 km southsoutheast of Chennai.

It is very likely to move nearly northwards skirting Sri Lanka coast during next 12 hours. Thereafter, it will move north-northwestwards and cross north Tamil Nadu-Puducherry coasts between Karaikal and Mahabalipuram around morning of 30th November as a deep depression with a wind speed of 50-60 kmph gusting to 70 kmph.

There is a possibility of marginal intensification of the deep depression into a Cyclonic Storm with wind speed 60-70 kmph gusting to 80 kmph over southwest Bay of Bengal during the evening of 28th November to morning of 29th November 2024.

The system is being tracked by DWR Karaikal. A continuous watch is being maintained for the movement and intensification of system.

Forecast track and intensity are given in the following table:

Date/	Position	Maximum sustained surface	
Time (IST)	(Lat. ⁰N/ long. ⁰E)	wind speed (Kmph)	disturbance
28.11.24/1130	9.2/82.3	55-65 gusting to 75	Deep Depression
28.11.24/1730	9.6/82.4	60-70 gusting to 80	Cyclonic storm
28.11.24/2330	10.1/82.2	60-70 gusting to 80	Cyclonic storm
29.11.24/0530	10.6/81.8	60-70 gusting to 80	Cyclonic storm
29.11.24/1130	11.0/81.4	50-60 gusting to 70	Deep Depression
29.11.24/2330	11.5/80.5	50-60 gusting to 70	Deep Depression
30.11.24/1130	12.0/79.7	40-50 gusting to 60	Depression

<u>Warnings:</u>

(i) Rainfall Warning:

Tamil Nadu & Puducherry: Light to moderate rainfall at many places with Heavy rainfall at isolated places is very likely over North coastal Tamil Nadu-Puducherry on 28th November and heavy to very heavy rainfall at a few places and extremely heavy rainfall at isolated places is likely over north Tamil Nadu – Puducherry on 29th and isolated heavy to very heavy rainfall on 30th November & 1st December.

Coastal Andhra Pradesh: Light to moderate rainfall at many places with heavy to very heavy rainfall at isolated places is likely over south coastal Andhra Pradesh on 29th to 30th November; extremely heavy rainfall at isolated places on 29th November.

Rayalaseema: Light to moderate rainfall at many places with heavy to very heavy rainfall at isolated places is likely on 29th & 30th November; extremely heavy rainfall at isolated places on 29th November. **South interior Karnataka:** Light to moderate rainfall at many places with isolated heavy rainfall at isolated places is likely on 29th, heavy to very heavy rainfall at isolated places on 30th November and 1st December and heavy rainfall at isolated places on 2nd December.

Kerala: Light to moderate rainfall at many places with heavy rainfall at isolated places is likely on 29th November and heavy to very heavy rainfall at isolated places on 30th November & 1st December.

(ii) Wind warning:

- Southwest Bay of Bengal: Squally wind speed reaching 55-65 kmph gusting to 75 kmph is very likely to prevail over southwest Bay of Bengal till 30th forenoon There could be an increase in wind speed becoming gale wind speed reaching 65-75 kmph gusting to 85 kmph over this region during evening of 28th November till morning of 29th November.
- Adjoining areas of Westcentral Bay of Bengal: Squally wind speed reaching 40-50 kmph gusting to 60 kmph is prevailing over adjoining areas of westcentral Bay of Bengal. It is likely to increase becoming 50-60 kmph gusting to 70 kmph from 29th evening till 30th November afternoon.
- Along & off North Tamil Nadu Puducherry and adjoining South Andhra Pradesh coasts: Squally wind speed reaching 45-55 kmph gusting to 65 kmph is prevailing along & off North Tamil Nadu - Puducherry and adjoining South Andhra Pradesh coasts. It is likely to increase becoming 50-60 kmph gusting to 70 kmph from 29th evening till 30th November afternoon.
- Along & off East Sri Lanka coasts: Squally wind speed reaching 55-65 kmph gusting to 75 kmph is very likely to prevail Along & off East Sri Lanka coasts till 29th morning. It would decrease gradually thereafter becoming 45-55 kmph gusting to 65 kmph by 30th November morning and further decrease thereafter.
- Along & off South Tamil Nadu coast and Gulf of Mannar: Squally wind speed reaching 40-50 kmph gusting to 60 kmph is likely to prevail till 29th evening. It would increase thereafter, becoming 45-55 kmph gusting to 65 kmph till 30th morning and gradually decrease thereafter.

(iii) Sea condition:

- Rough to very Rough Sea conditions is very likely over southwest Bay of Bengal adjoining areas of westcentral Bay of Bengal, Gulf of Mannar and along & off Tamil Nadu-Puducherry, South Andhra Pradesh and East Sri Lanka coasts till 30th November evening.
- The Sea condition could be very rough to high over Southwest Bay of Bengal during evening of 28th to morning of 29th November.

(iv) Fisherman warning:

- Fishermen are advised not venture into southwest Bay of Bengal adjoining areas of westcentral Bay of Bengal, Gulf of Mannar and along & off Tamil Nadu-Puducherry, South Andhra Pradesh and East Sri Lanka coasts till 30th November forenoon.
- Fishermen out at sea are advised to return to coast.

(v) Impact Expected [over Tamil Nadu – Puducherry, south Andhra Pradesh, south interior Karnataka and Kerala]

- Localized Flooding of roads, water logging in low lying areas.
- Occasional reduction in visibility due to heavy rainfall in some areas.
- Disruption of traffic in major cities due to water logging in roads leading to increased travel time in some areas.
- Minor damage to kutcha roads.
- Damage to horticulture and standing crops in some areas due to inundation.

(vi) Action Suggested

- Fishermen are advised not venture into southwest Bay of Bengal adjoining areas of westcentral Bay of Bengal, Gulf of Mannar and along & off Tamil Nadu-Puducherry, South Andhra Pradesh and East Sri Lanka coasts till 30th November forenoon.
- Fishermen out at sea are advised to return to coast.
- Check for traffic congestion on your route before leaving for your destination.
- Follow any traffic advisories that are issued in this regard.
- Avoid going to areas that face the water logging problems often.
- Special care may be taken for fishing ponds and poultries over coastal areas.
- Avoid staying in vulnerable structure.

(vii) Agromet advisories [over Tamil Nadu – Puducherry and Andhra Pradesh, south interior Karnataka and Kerala]


Provide adequate drainage facilities for the removal of excess water from rice, cotton, sugarcane, turmeric and vegetable fields, coconut and banana orchards. Provide mechanical support to banana plants to prevent lodging.

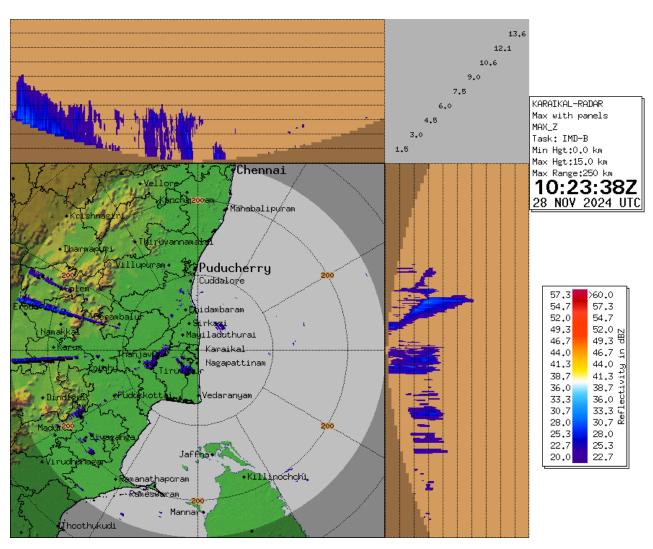
- Make arrangements to drain out excess water from the standing crop fields and fruit orchards in Kerala and Coastal Andhra Pradesh.
- Harvest the matured crops and keep it in safe place.
- Provide mechanical support to horticultural crops and staking to vegetables.

Next bulletin will be issued at 2030 hours IST of today, the 28th November, 2024.

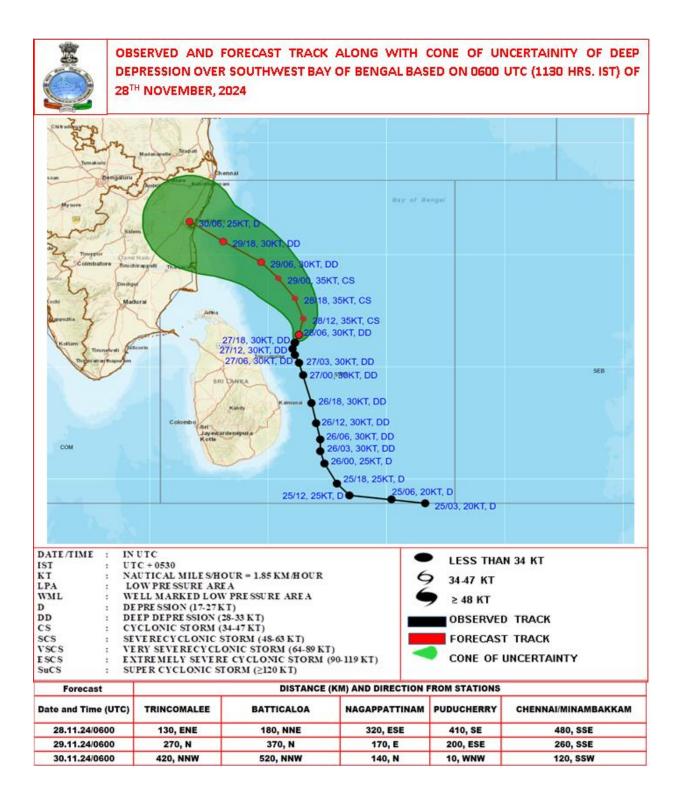
Copy to: ACWC Kolkata/ACWC Chennai/CWC Thiruvananthapuram/CWC, Vishakhapatnam

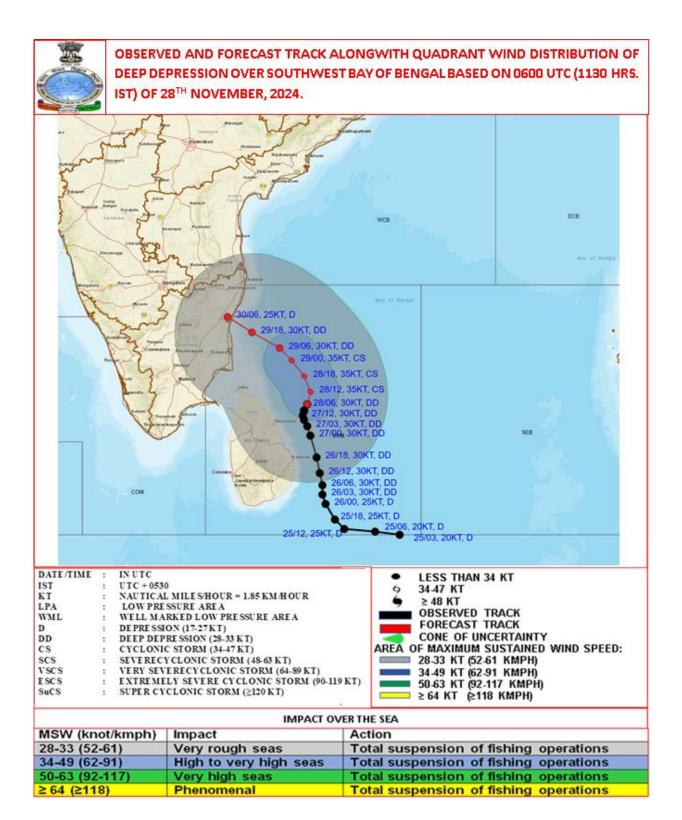
(Dr. Ananda Kumar Das) Scientist F, RSMC, New Delhi Bhubaneswar/MC, Amaravati/MC,



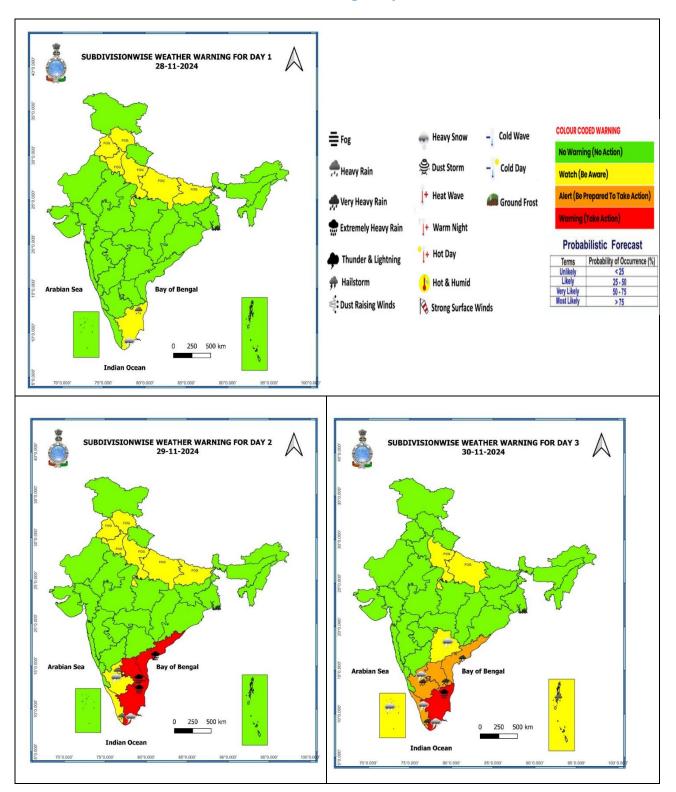


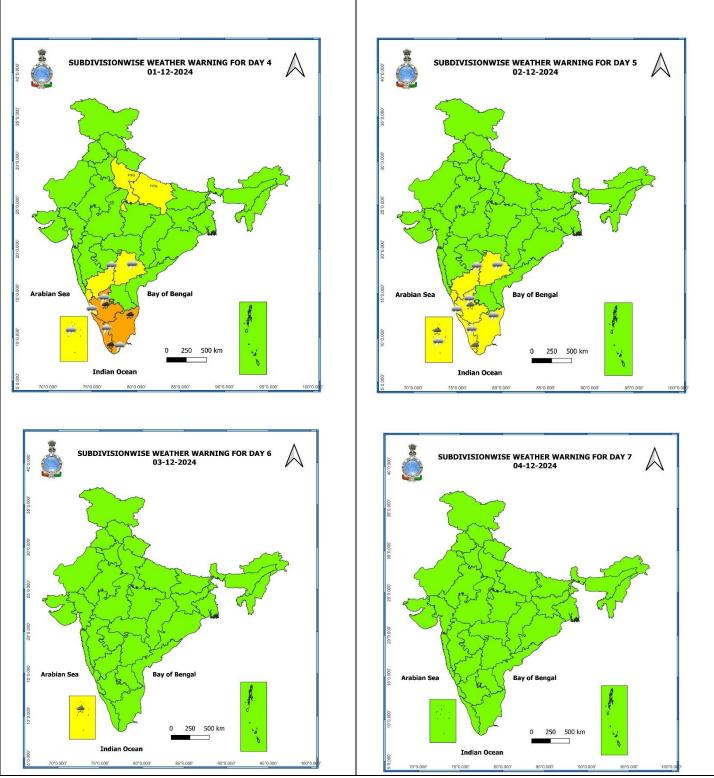
Doppler Weather Radar Observation (Max Z) at Karaikal





Weather Warning Graphics





- Action may be taken based on ORANGE AND RED COLOUR warnings.
- Vulnerable regions likely urban and hilly areas action may be initiated for heavy rainfall warning.
- As the lead period increases forecast accuracy decreases.

Flash Flood Guidance

